

February 17, 2021

Mr. Frank Bumstead and Commission Members Inland Wetlands and Watercourses Commission Town of North Haven Memorial Town Hall 18 Church Street North Haven, CT 06473

Re: Response to REMA Comments Slate Upper School 5100 Outer Ridge Road North Haven, Connecticut SLR #16156.00003

Dear Chairman Bumstead and Commission Members,

SLR International Corporation (SLR) is in receipt of a letter from REMA Ecological Services, LLC, dated January 25, 2021, regarding the above-referenced project. We offer the following responses to the engineering comments contained therein:

AQUIFER PROTECTION ZONE

In accordance with regulations, plans and reports have been submitted to the Regional Water Authority (RWA) and the Connecticut Department of Public Health (CTDPH) for a project within an Aquifer Protection Area. RWA has reviewed the plans twice. Copies of those two letters are in the town files. RWA has not expressed any concerns with the project. The project has been designed to comply with the Connecticut Department of Energy & Environmental Protection's (CTDEEP) water quality guidelines. The first flush runoff has been directed to the aboveground basin to meet CTDEEP's water quality requirements. In addition, a hydrodynamic water quality chamber has been provided to pre-treat the water in the system based on the flow for expected rainfall events.

SOIL ERODIBILITY

All construction activities have been protected with erosion controls. A detailed construction phasing plan and erosion control plan are included with this submission. These plans show that at no time will the entire area be disturbed. The proposed erosion control plan has been designed to mitigate any temporary construction activities. It is our professional opinion that the implementation of the erosion control and phasing plans will prevent any adverse impacts on the adjacent wetlands.

WATER QUALITY

The underground chambers will include a liner and be solely for detention. No infiltration was used in calculations for the chambers or the aboveground basin. The underdrain has been removed from the stormwater basin. The first flush runoff from the watershed draining to the underground chambers



(WS 12) has been directed to the aboveground basin to meet the CTDEEP water quality requirements. The proposed plan includes several best management practices to protect the adjacent wetlands.

HYDROLOGIC SIZING CRITERIA

The underdrain in the basin has been eliminated so that some, but minimal, infiltration can occur.

The site design has been revised to create more green stormwater practices and reduce impervious coverage. The revisions will introduce a new green roof area over the northern building as well as eliminate the sidewalks and narrow paved walkways around the buildings. The 5,930-square-foot reduction (12.1% reduction) of the proposed impervious area will result in a final impervious coverage from the development of 0.99 acres. Per the CTDEEP *Stormwater Manual* definition, the Stream Channel Protection criterion does not apply if a site has less than or equal to 1 acre of impervious cover. Therefore, this criterion is no longer applicable.

IMPACTS TO WETLAND HYDROLOGY

Under existing conditions, the drainage area of the direct discharge to the aforementioned wetland fringe is 5.31 acres. Under proposed conditions, the direct discharge area to the wetland fringe will be reduced by only 0.62 acres (a reduction of 12% from existing conditions). This reduction in the drainage area will not cause a significant adverse impact to the wetland fringe. It should be noted that the proposed development will not cause a diversion that reduces the drainage area to the downstream wetlands off the property to the west. Illustrative watershed maps for both existing and proposed conditions are attached.

If you have any questions, please do not hesitate to contact me at (203) 271-1773.

Sincerely,

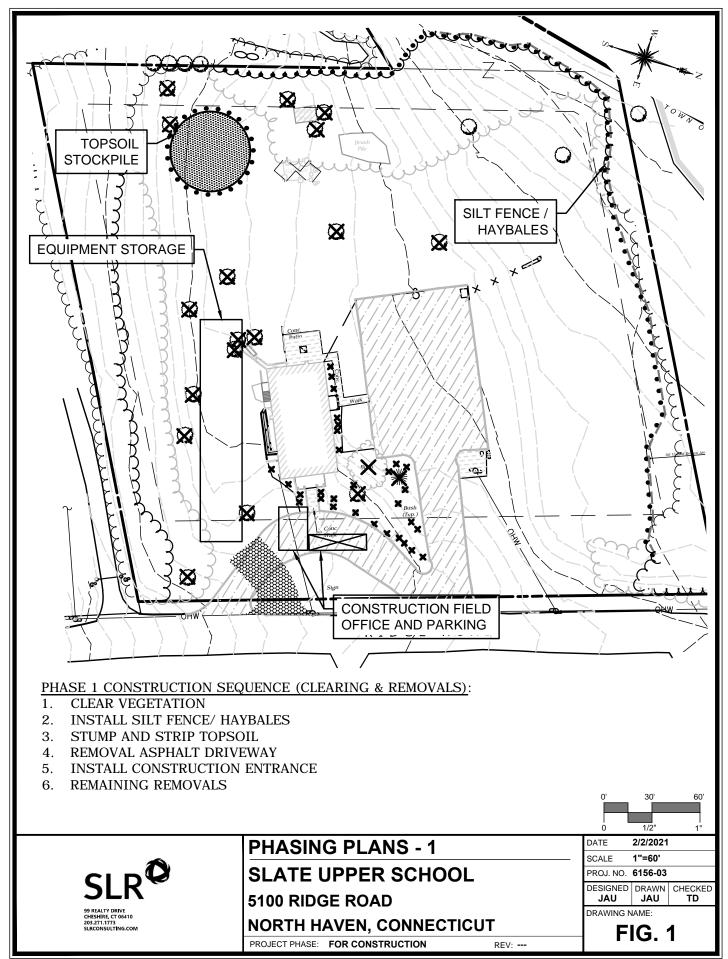
SLR International Corporation

Thomas J. Daly, PE Manager of Civil and Structural Engineering

cc Ms. Jennifer Staple-Clark Attorney Tim Lee Attorney Tim Hollister

Enclosures

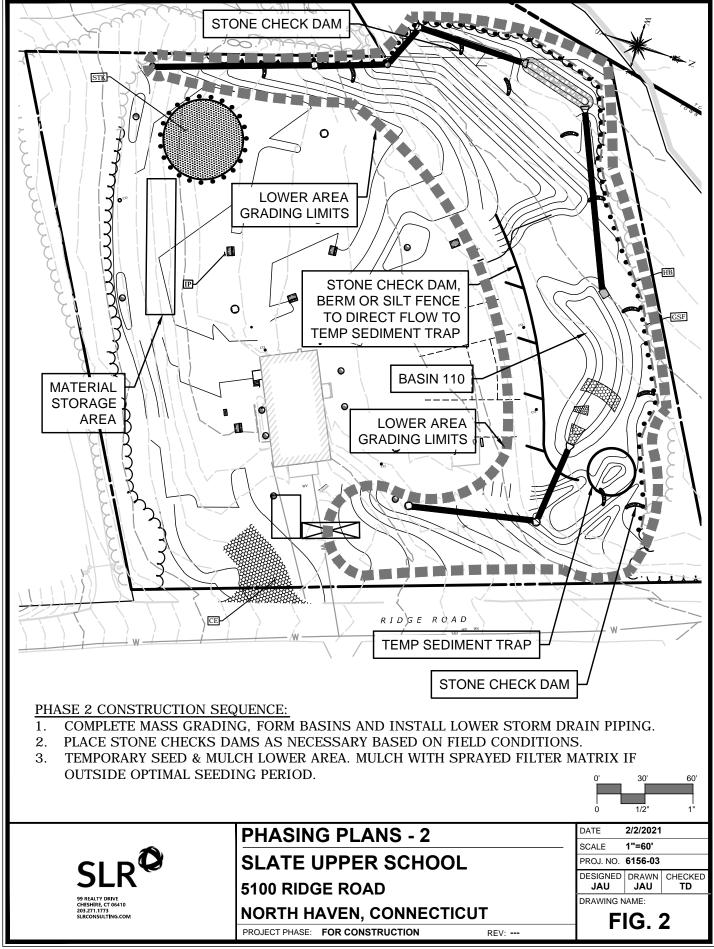
16156.00003.f1721.ltr.docx

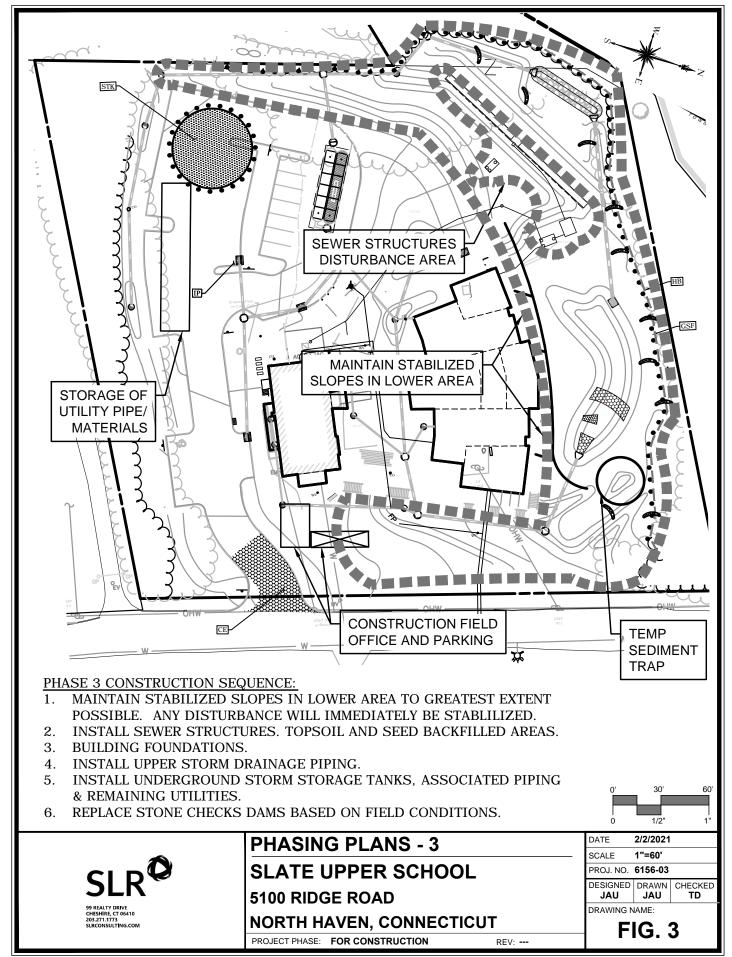


February

17

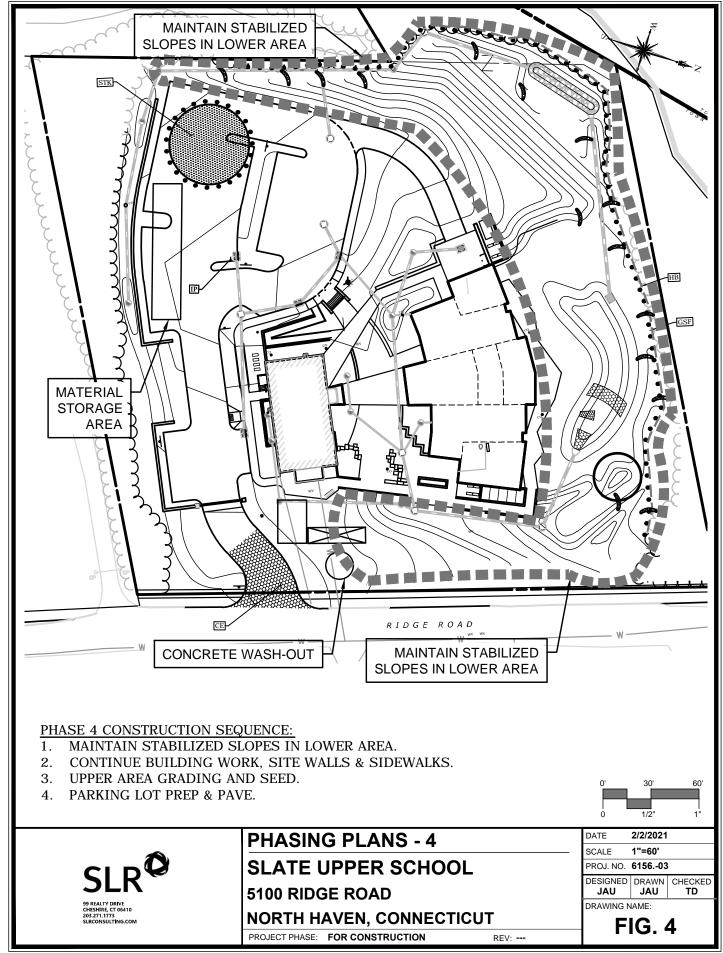
9:25am





Drawing: W:\CADDESIGN\6156-03-DE\CAD\SU-UTILITIES.DWG Layout Tab:PH.3

Plotted by: AGORALSKI On this date: Wed, 2021 February 17 - 9:27am



Drawing: W:\CADDESIGN\6156-03-DE\CAD\SU-GRADING.DWG Layout Tab:PH.4

